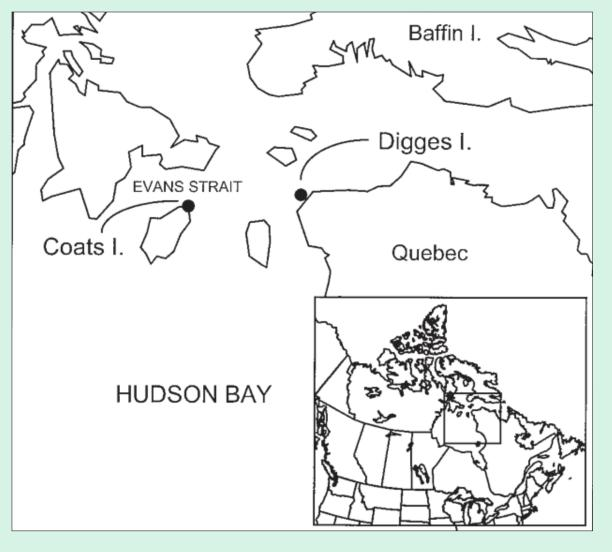


Linking foraging flexibility, energetic physiology, and environmental variability in an Arctic seabird Alyssa L. Eby^{1*}, Graham H. Sorenson¹, H. Grant Gilchrist², Allison Patterson³, Kyle Elliott³, Oliver P. Love¹ ¹ University of Windsor, ² Environment and Climate Change Canada, ³ McGill University

Introduction

- Climate change is increasing variability of sea ice conditions and concentrations in the Arctic¹⁻³
 - Impacts release of sea ice algal and phytoplankton blooms¹
 - Leading to changes in abundance and distribution of fish and invertebrate species^{2,4,5}
- Thick-billed murre (Uria lomvia) are an Arctic breeding seabird – Prey include pelagic and benthic fish, and invertebrates¹⁻³
- Can thick-billed murres adapt to a rapidly changing climate?
- Using GPS tracking and measures of energetic physiology we are comparing foraging trips of thick-billed murres at different sized colonies in response to environmental variability



- Digges Island, Nunavut
- 400,000 breeding pairs⁶
- Data from 2014-2016
- Coats Island, Nunavut
- 30,000 breeding pairs⁶
- Data from 2015, 2017, 2018 and 2019

Figure 1. Map of northern Hudson Bay showing the location of Coats and Digges Island, Nunavut, Canada murre colonies.²

Methods

Fieldwork

- Capture adult murres with noose pole at nest sites
- Attach GPS/GPS
- accelerometer CatTrack and Technosmart – Remove 2-5 days later
- Blood sampling before and after foraging trip
- Monitor nest sites to determine nesting phenology

Physiological Metrics

- Use energetic physiology to examine foraging success
- Baseline corticosterone
- Beta-hydroxybutyrate
- Non-esterified fatty acids
- Plasma triglycerides
- Use blood stable isotopes to examine foraging niche⁷ $-\delta^{13}C \& \delta^{15}N$



Environmental Conditions

- Determine the level of environmental variability at each colony
- Using remote sensing images in ArcGIS measure:
 - Sea ice concentration
 - Chlorophyll-a concentration
 - Sea surface temperature
 - Bathymetry





*ebya@uwindsor.ca, Twitter: @oliverlovelab

Results

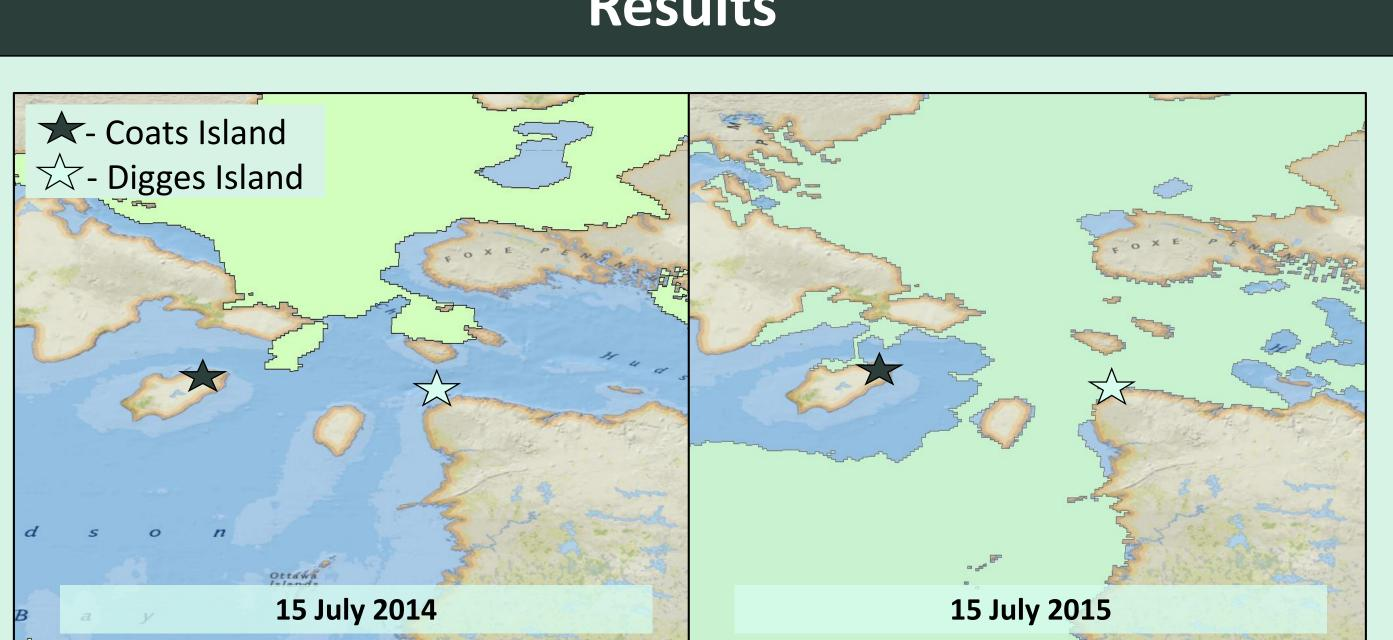


Figure 2. Sea ice concentration surrounding Coats Island, Nunavut and Digges Island, Nunavut in 2014 and 2015 on July 15th – late incubation/early chick-rearing period.⁸

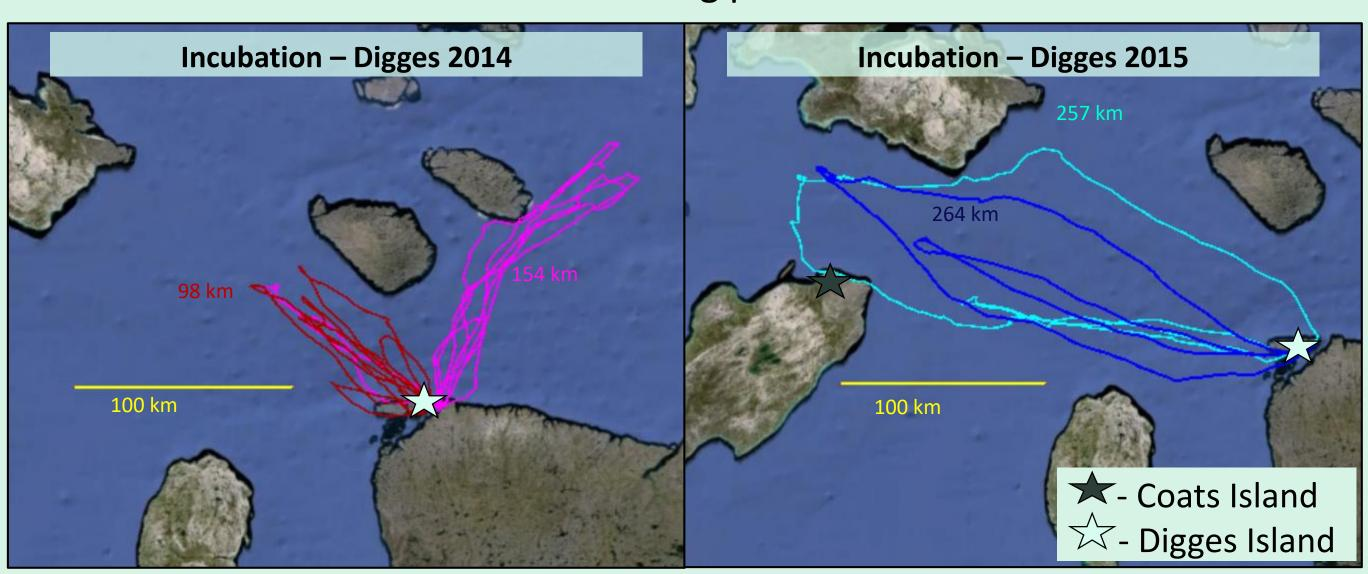
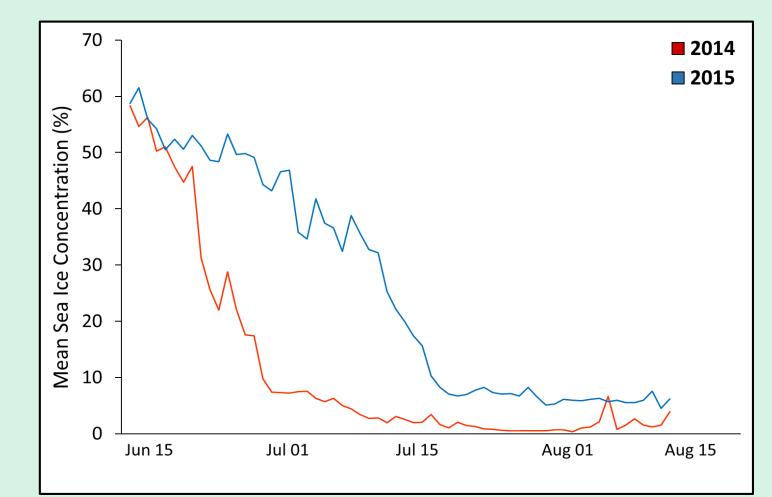
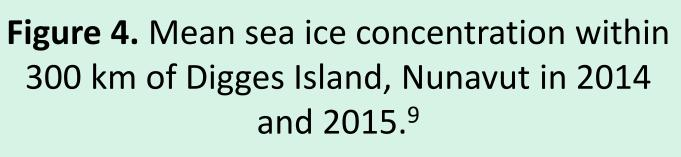


Figure 3. Sample GPS tracks from thick-billed on Digges Island, Nunavut during the incubation period in 2014 and 2015.



Σ



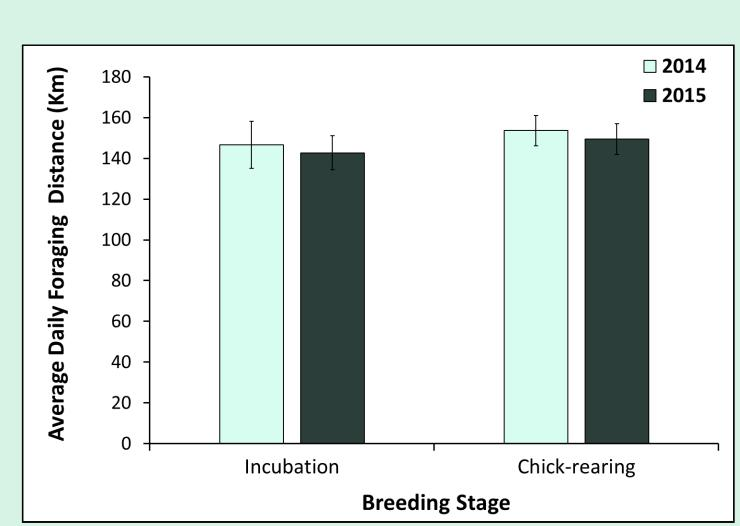
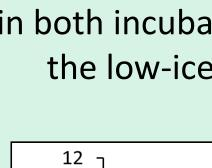
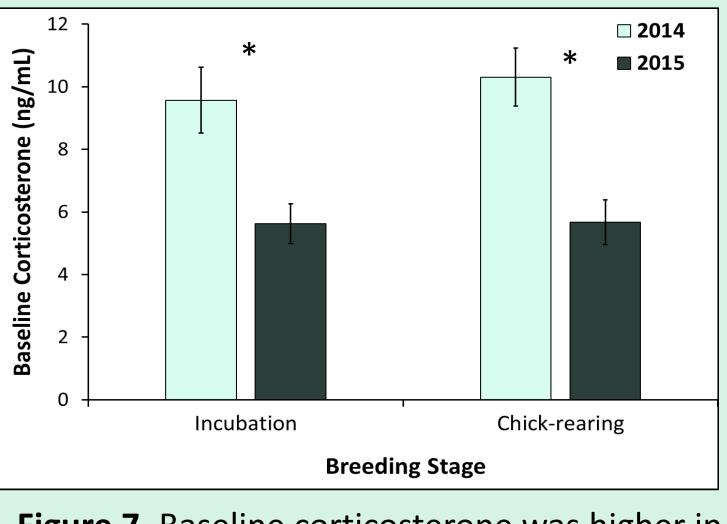


Figure 6. Average daily foraging distance did not differ between years during incubation or chick-rearing at Digges Island, Nunavut.⁹





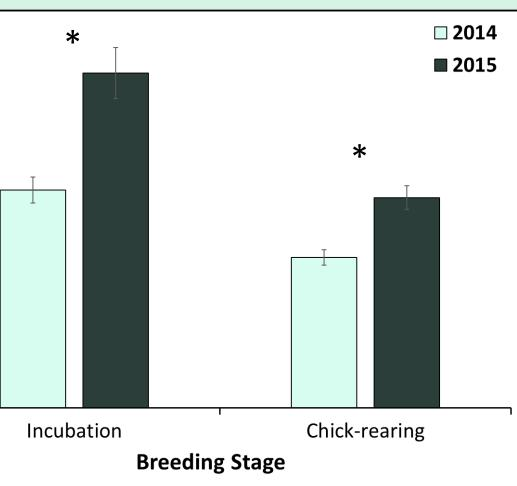


Figure 5. Maximum foraging distance was lower in both incubation and chick-rearing stages during the low-ice year at Digges Island, Nunavut.⁹

Figure 7. Baseline corticosterone was higher in both incubation and chick-rearing stages during the low-ice year at Digges Island, Nunavut.⁹

- At Digges Island sea ice concentration varied between years Lowest ice concentration observed in 2014
- In a low ice year murres made shorter foraging trips
- However, murres made more foraging trips overall
- Baseline corticosterone was higher in 2014, suggesting an increase in energetic demand associated with decreased sea ice concentration



Future Directions

- 2015 and 2017-2019
- Compare foraging flexibility of murres on Digges Island to Coats Island in relation to environmental conditions
- Relate foraging strategies and physiology to fitness as predictors of inter-colony variation in success





Literature Cited

1. Ramirez et al. 2017 Sci Rep. 7: 1-9; 2. Gaston, Woo, and Hipfner 2003 Arctic 56(3): 227-233; 3. Gaston, Gilchrist, and Hipfner 2005 Anim. Ecol. 74(5): 832-841; 4. Sydeman et al. 2015 Science 350(6262):772-777; 5. Gaston and Elliott 2014 Mar. Ecol. Prog. Ser. 6. Gaston et al. 2013 Biol. Conserv. 168: 134-143; 7. Woo et al. 2008 J. Anim. Ecol. 77(6): 1082-1091; 8. Fetterer et al. 2017 NSIDC: National Snow and Ice Data Center; 9. Sorenson, G. 2016. MSc Thesis, University of Windsor



Conclusions

• Analyze Digges Island data from 2016 and Coats Island data from

